561>576World Heritage

Upper Middle Rhine Valley

Boppard/Bad Salzig

Buchholz · Herschwiesen · Hirzenach · Holzfeld · Oppenhausen · Rheinbay · Udenhausen · Weiler



What's where



Title picture:

Vierseenblick

A few minutes away on foot from the lift station, you come to the famous Vierseenblick (Four Lakes View) viewpoint from where you have a view of the Rhine, which looks like a chain of four sparkling lakes. The Vierseenblick, with its restaurant of the same name, is a starting point for many circular trails.

Photographer: Wilfried Mohr

The Town of Boppard

The town of Boppard lies in the middle of the World Heritage area of the Upper Middle Rhine Valley, not far from the Loreley. The past and the present merge here into picturesque scenes of winegrowing and inn-keeping, fishing and ferrying and those vital traditions live on, in and around the ancient town. The town of Boppard offers you the best of opportunities to get to know the surrounding valley in all its many-faceted traditions. Our cultural treasures are waiting here for you to enjoy them, and we are looking forward to seeing you!

CONTENTS

Acknowledgements & contents	2-3
Views of Boppard	4-
Shipping lines	(
Elector's castle/Museum	
Bodobrica' Roman Fort	:
Places worth seeing	9-1
The healing Spa of Bad Salzig	1
Castles around Boppard	16 -1
Library, town hall & cinema	18
Cycling & nordic walking	19
Rambling & rock climb	20-2
Maps of Boppard & Bad Salzig	22-23
Winegrowing Bopparder Hamm	24-2
Vintners, wineries & wine shops	26-2
Cafés & Inns	28-29
Restaurants	30-3
Things worth knowing from A to Z	34-3

3

Acknowledgements:

PUBLISHED by:

Tourist Information Boppard, January 2019

LAYOUT AND PRODUCTION:

DENKSCHERZ. Grafik-Design.Werbung/Boppard

TEXTS & EDITING:

Tourist Information Boppard, Klaus Brager/Boppard, Jörg Hohenadl/Köln, Christiane Mißling/Bopparda

ILLUSTRATIONS:

We would like to thank all photographers and agencies for their readiness to provide us with photos to appear in this brochure. Tourist Information Boppard will be glad to supply names of people and institutions in this connection.

All information given regarding prices, services and other details in this brochure is based on that supplied to us by respective businesses and institutions (State of January 2019). The editors of this brochure can therefore not be held responsible either for its accuracy or completeness.

All barrier-free establishments are marked with following symbol: (V)



Barrierefreiheit

Guided tours of the town



Get acquainted with Roman, medieval and modern Boppard during an approx. 1.5-hour long guided city tour. Learn interesting facts about the city's history spanning over 2000 years. Visit our homepage www.boppard-tourismus.de for more information on our themed and regional guided tours bookable on request.

Tourist Information Boppard I Tel. +49 6742-3888
Guided tours of the town for groups can be booked all year round on request.
Guided tours for individuals (max. party of 25) all year round every
Saturday at 11.00 am I During the season (Eastern to end of October)
additionally every Wednesday at 2.00 pm I PRICE: € 3.00 per person

Lookout Points



Gedeonseck:

Gedeonseck vantage point and the panorama restaurant of the same name are just a short walk from the chairlift's upper terminus. The view of the big Rhine loop from here is fantastic.



Eisenbolz:

The 'Eisenbolz' is a hill with a circular route between Boppard and Bad Salzig and is especially suitable for Nordic walking. From here, you have a fantastic view of both localities, the "Hostile Brothers" and the Rhine itself.



Five Lakes View:

Visitors to the Five Lake View observation tower are rewarded with breathtaking views into the Rhine Valley and of the Hunsrück, Eifel and Westerwald peaks once they have climbed the 27.4 m to the top. The observation tower is located between Bad Salzig and the Fleckertshöhe on federal road K117.

Tourist Information Boppard | Tel. +49 6742-3888 | boppard-tourismus.de

Chair lift



It takes 20 min. in the chair lift from the valley boarding station, Mühltal, to Gedeonseck and Vierseenblick high up on the hill. It is an unforgettable experience and something which no tourist should miss. From the top you can enjoy a unique panoramic view over the largest loop in the Rhine at Boppard. You can take your bicycle with you.

Sesselbahn Boppard GmbH I Mühltal 12 valley station ITel. +49 6742-2510 sesselbahn-boppard.de I info@sesselbahn-boppard.de I OPENING TIMES: April to October 10.00 am to 6.00 pm I PRICES: adults/children (up to 14) single € 5.50/3.00 I return € 8.50/4.50 I group price for 15 people or more € 7.50 per person return

Hunsrück Railway



The Hunsrück Railway which travels from Boppard to Emmelshausen, passing through Boppard's woodlands and Buchholz, is one of the most beautiful railway routes in Germany. The route covers an altitude difference of around 980 ft, running through 5 tunnels and crossing 2 impressive viaducts. Wonderful views are guaranteed during the trip.

RHENUS-VENIRO | Tel. +49 651 - 970672101 | hunsrueckbahn.de OPERATING TIMES: all the year round | timetable available at the Tourist Information Boppard

PRICES: to Buchholz: adult € 3.00 | return € 6.00 | children up to 14 years € 1.80, return € 3.60 | to Emmelshausen: adult € 5.00 | return € 10.00, children up to 14 years € 3.00 | return € 6.00

Rhine Promenade - A Green Oasis



Along the more than 3 km long river bank you can enjoy Mediterranean flair with magnificent villas, gardens, a wide variety of restaurants, hotels, cafés with terraces, and plenty of space to stroll, ramble and chill along the river.

Köln-Düsseldorfer (KD) 🕡





Köln-Düsseldorfer is the only shipping line which runs the whole length of the World Heritage area of the Upper Middle Rhine Valley and offers 160 opportunities to board and disembark.

Rheinallee Tel. +49 6742-2232 k-d.com



Loreley Line Weinand





Enjoy the scenic beauty of our World Heritage site on one of these exclusive passenger vessels. Departures from pier no. 2

Rheinallee/Burgplatz Tel. +49 6773-341 loreley-linie.de



Hebel-Line (V)





Trips by boat along the Rhine and Moselle. Prices and timetables can be found in the current bulletin.

Rheinallee 35 Tel. +49 6742-2420 hebel-linie de

Timetables for the shipping companies are available at the Tourist Information Boppard or directly from the shipping lines.

Elector's castle/Museum (V)



The buildings of the Elector's Castle, which are directly next to the Rhine, form a rectangle with an inner courtyard. A five-storey keep rises above the courtyard. For a long time, it was thought that it had been founded by Archbishop-Elector Baldwin of Trier. More recent investigations show that this medieval Rhine fortress was founded as long ago as 1265 by Richard of Cornwall. He laid the foundation stone for the mighty keep. Building stopped for some time after Boppard was pledged to the Bishop of Trier, Baldwin of Luxembourg, in 1312. It was not possible to extend the keep until after military occupation in 1327. The building initially served as a fortress to control the town, then as a toll station on the Rhine. The museum has experienced many changes during its more than hundred-vear history in the Electoral Castle. One of the most extensive of these was its refurbishment after the building had been restored. This now forms one of the focal points - the castle has become an exhibit. Extracts from Boppard's history in the late Middle Ages and the early modern period are exhibited in the town history section. The extensive collection of bentwood furniture also tells the story of the life of Michael Thonet, a son of the town, who began as a craftsman with an idea and created a world concern. Regularly changing history and art-related exhibitions and events are part of the normal programme of the museum.

Museum Boppard | Elector's castle | Burgplatz 2 | Tel. +49 6742-8015984

OPENING TIMES: Tuesday to Friday 10.00 am to 5.00 pm, Saturday and Sunday 11.00 am to 6.00 pm, on public holidays also open on mondays 11.00 am to 6.00 pm I Closed between 4th of Advent to the Three Magi Up-to-date informations: museum-boppard.de TOWN MAP: A

Places worth seeing



'Bodobrica' Roman Fort

Roman history at every turn. Boppard was one of the most important Roman settlements on the Middle Rhine. As a direct result of Julius Caesar's triumphal campaigns in Germania, this region also came under Roman control. The area was formerly occupied by the Celts who gave the name 'BAUDOBRIGA' to their ancient settlement. After traces of early Roman occupation at the start of the Mühltal, not far from what now constitutes the western borders of the town, in the middle of the fourth century work began on a substantial fortification called BODOBRICA, from which the present name BOPPARD is derived. The proportions of the late Roman fortress, which is located right on the banks of the Rhine, are impressive. It measures around 1,010 by 505 feet, forming a rectangle of around 4.7 hectares. The walls are 10 ft. thick to the inland side and 8 ft. thick towards the Rhine. It was 29 ft. high and thus presented an impressive obstacle to intended attack. In addition, on the inland side, the fortress boasted 20 horseshoe-shaped towers, each at regular intervals of about 88 ft., which offered additional protection against a possible attack from that direction. Later times became too disturbed for the Roman occupiers and they finally left the Rhine, the former ancient fortress formed the heart of the settlement from which the current town developed. Today, Boppard's streets and squares vibrate with modern life, but its origins are still clearly visible. We can see the ruins of Roman occupation with its mighty fortification, which still surrounds the current town centre, and indeed the walls of this Roman fortress are the best preserved in Germany.

Angertstraße/Kirchgasse | Tel. +49 6742 - 3888 | Tourist Information Boppard TOWN MAP: B

8

St. Severus Church (V)



The twin-towered, late Romanesque St. Severus parish church (13th cen.) is a minor basilica built over the original Roman military baths, has a rich architectural structure and decoratively painted arches with the legend of St. Severus. The Triumphal Cross (13th century), the font (5th century) and the early Christian gravestones are particularly worth seeing.

Marktplatz 7 | Tel. +49 6742-2315 | Catholic Congregation of St. Severus TOWN MAP: C

Carmelite Church (V)



The Gothic Carmelite Church (14th/15th century) houses a rich interior, including tombs and choir stalls (15th century). The Carmelite veneration of Mary can be seen in various representations of the Virgin, including the 'Grape Madonna' (outside), the 'Madonna with Rosary' and 'In Piety'. The former cloisters (18th century) now house the town administration, currently under restructurina.



Karmeliterstraße | Tel. +49 6742-2315 | Catholic Congregation of St. Severus I TOWN MAP: D

Church of Christ



The new Romanesque revival style 'Church of Christ' was inaugurated in the presence of the Prussian King Friedrich Wilhelm IV in 1852. The interior soars up to a dome-like vault supported by slender columns. The south wing of the atrium was turned through 90 degrees in 1975 due to the building of the federal highway.

Pastorsgasse 9 d l Tel. +49 6742-2343 l Parish office TOWN MAP: F

The Priory at Hirzenach



The church, the vicarage and the garden in Hirzenach constitute an ensemble. The origins of the church of St. Bartholomew (Romanesque tower) go back to the early 12th century (the early Gothic choir dates from around year 1250). The imposing vicarage (a former priory/18 th century) overlooks the listed Baroque garden.

Propsteistraße I Boppard-Hirzenach I Guided tours of the priory and its garden on request I Tel. +49 6761 - 9677552 (Mrs. End) The Provost's Garden can only be visited by prior arrangement or if gardeners are present I Tel. +49 160-91052324

Church of St. Peter in Chains Weiler



The church was built in the Romanesque style in the first half of the 13th century. The nave was built in the Gothic style. It is possible that Johann von Weiler built the first Weiler chapel. The building is assumed to be from the second half of the 13th century. The church lies on the Way of St. James and offers pilgrims the opportunity to collect a Way of St. James pilgrim's stamp.

Zur Peterskirche I Boppard-Weiler I Tel. +49 6742-2315 OPENING TIMES: daily 10.00 am to 6.00 pm




Protestant Church at Holzfeld



On a small hill in the centre of Holzfeld stands its protestant church, built in the 18th century. Because of its structureless appearance and the square west tower (15th century) the church gives a very defiant impression. The interior of the church houses a very old baptismal font made of basalt lava which is well worth seeing.

Boppard-Holzfeld | Tel. +49 6741-7470 (protestant congregation)

Church of St Giles



Built in 1901 using older building materials, the neo-Gothic parish church of St Giles in the attractive Bad Salzig quarter is based on previous structures dating back to the 10th century.

The patron saint, Giles of St. Gilles, is depicted on the high altar with his characteristic emblem, the hind, in a wooden sculpture from the 14th century.

St. Ägidiusstraße | Boppard-Bad Salzig | Tel. +49 6742-2315

The Baroque Church of St. Pancras



Surrounded by a wall and in the middle of a former cemetery in Herschwiesen, stands the hall church of St. Pancras (1744-46). Its Baroque architecture and the fact that its furnishings are so consistently true to the period make it an interesting place to visit. Another place of pilgrimage is the miraculous image of the "Black Madonna" in Windhausen.

Pankratiusring | Boppard-Herschwiesen Tel. +49 6745-877 (Incumbent: Mr. Roos)

Historic tower



The largest remaining tower of the town wall stood on the side of the railway line near the hill until 1905. It had to give way to the construction of the Hunsrück Railway and was rebuilt on its current site as a water tower for steam engines. It now houses a winery and the boiler room for regional wine tasting.

Heerstr. 197 (Boppard town centre near station) I Open Mon. to Fri. 10.00 am to 6.00 pm, Saturday 10.00 am to 2.00 pm I leue@bopparder-weinkontor.de TOWN MAP: F

Mustard Mill in the Monastery of St. Martin



Experience a guided tour and demonstration in our historic mustard mill. See the careful manufacturing of delicate types of mustard. Afterwards, you can sample these Middle Rhine delicacies, along with delicious, cold pressed rapeseed oils, all free of charge.

Mainzer Straße 81Boppard | Tel. +49 6742-8747355 | Fax -8747310 Stiftung Bethesda St. Martin GmbH | Rheinwerkstatt



OPENING TIMES: Monday to Thursday 9.00 am to 12.15 pm and 1.00 pm to 3.30 pm, Fridays 9.00 am to 12.15 pm and 1.00 pm to 2.30 pm Guided tours: Monday to Sunday 11.00 am and 2.00 pm, Nov. to April guided tours by prior arrangement only I closed on Saturday and Sunday PRICES: adults € 3.00, children, and adults in groups € 2.50, children under 6 free I TOWN MAP: G

Marienberger Park



Boppard I Marienberg Tel. +49 6742-3888 Tourist Information Boppard TOWN MAP: H Behind the large Baroque building of the former Marienberg Monastery (18th century) which towers over Boppard, there is an extensive park belonging to the monastery, laid out as a landscaped park in the 19th century. The vast majority of the trees date back to this time. A large pond and paths oozing with atmosphere entice visitors to explore the surroundings. The Marienberg Park is the starting point for the Marienberg Traumschleife river dream loop of the same name.



Historical dwelling 'Haus Heimburger' (Schnuggelelsje)

The children of Boppard loved Ms Else Heimburger's little shop (* 1908, † 1994), Schnuggelelsje. This antique shop was stocked full of large sweet jars, filled with all kinds of sweet goodies. Here, sweets were sold for only a few pfennigs (Haus Heimburger, one of the oldest half-timbered houses in Boppard). Heimburger House, one of the oldest half-timbered houses in Boppard, now houses a restaurant.

Ecke Kronengasse / Untere Marktstraße 24 I Boppard Zentrum TOWN MAP: I

Historical dwelling, formerly named 'Teehäusje'

The historic dwelling, former 'little tea house' in Lower Market Street, is the oldest half-timbered building in Boppard and was built in the year 1519. It now accomodates a café.



Untere Marktstraße 10 Boppard town centre TOWN MAP: J

The Healing Spa of Bad Salzig



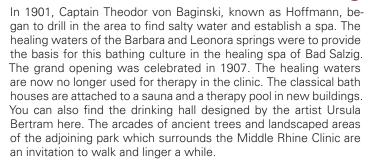
Half-timbered houses in the historic part of the town

There are many old half-timbered houses to admire in the town centre, e.g. in Kronengasse, in Untere Marktstraße, in the market place and in the Balz district. Of special interest are 'Haus Bodenbach' where the gables stand on posts and are richly carved, and the 'Haus zur Arche' (16th/17th century), both of which are in the Oberstraße

Eltzer Hof

One example of the many medieval residences belonging to the privileged at that time in Boppard is the carefully restored 'Eltzer Hof' (corner Oberstraße/Karmeliterstraße). The building to the rear dates back to the 16th century, while the main building at the front is from the 18th century. The coat of arms of the noble families of Eltz (lion) and Faust von Stromberg (chessboard) adorn the gable.

The healing spa of Bad Salzig with its park (v)



Tourist Information Boppard I Tel. +49 6742-3888 I boppard-tourismus.de

Ritter-Schwalbach-Haus

One part of the current Federal Academy (formerly a monastery for Franciscan monks) is the Ritter-Schwalbach-Haus (Rheinalle 23) on the banks of the Rhine (13 th/15 th century), one of the oldest houses in Boppard. It is a square, three-storey building with little bay window turrets and pointed, helmet-like towers standing next to the medieval 'Sandtor' (Sand Gate).







Castles Castles



The Hostile Brothers

Sterrenberg and Liebenstein Cas- The only hill fortress which has tles, which are located right next itage area of the Upper Middle fen. Due to the great popularity tion of the castles, which are Iv referred to as the 'Hostile Brothers' than under their real names.

Burg Sterrenberg I Kunz family Landgasthof 'Zum weißen Schwanen GmbH' | Tel. +49 2627-9820 burg-sterrenberg.com

Burg Liebenstein I Nickenig family Tel. +49 6773-308 and -251 castle-liebenstein.com

Marksburg

survived destruction on the Rhine to each other in the World Her- gives a daily insight into the Middle Ages. The value and signi-Rhine Valley near Kamp-Bornho- ficance of this landmark lies above all in its complete preserof the legend and unique loca- vation as a medieval fortification. The imposing fortress with separated by two shield walls, buildings mainly dating from the two castles are more wide- the 13th to 15th centuries lets visitors experience an authentic journey into the Middle Ages.

> 56338 Braubach Tel. +49 2627-206 I marksburg.de marksburg@deutsche-burgen.org

OPENING TIMES:

Daily open. 2nd of Nov. to 22nd of Mar. guided tours at the full hour between 11.00 am to 4.00 pm, 23rd of Mar. to 3rd of Nov. guided tours several times the hour between 10.00 am to 5.00 pm. Closed 24th and 25th of Dec.

Pfalzgrafenstein

Like a stony ship, the Pfalz is anchored on a rocky reef in the middle of the river, near the town of Kaub. The island castle was built at the beginning of the 14th century to collect the Rhine toll. Today a small ferry takes visitors from Kaub over to the castle.

56349 Kaub I Tel. +49 172-2622800 burg-pfalzgrafenstein.de

OPENING TIMES:

Feb. to 14th of Mar., and Nov. open on Sa., Su. and public holiday between 10.00 am to 5.00 pm, 15th of Mar. to end of Oct. open Tu. to Su. and public holiday between 10.00 am to 6.00 pm. Last entry 45 min. before closing. Closed on Mo. (except publ. holiday), Dec. and Jan.

Stolzenfels Castle

Neo-Gothic building with wall paintings, original fixtures, artworks and suits of armour. Direction Koblenz on the left side of the Rhine rises Castle Stolzenfels, built in the 19th century from the ruins of a 13th century castle.

56075 Koblenz I Tel. +49 261-51656 schloss-stolzenfels.de

OPENING TIMES:

Feb. to 14th of Mar., and Nov. open on Sa., Su. and public holiday between 10.00 am to 5.00 pm, 15th of Mar. to end of Oct. open Tu. to Su. and public holiday between 10.00 am to 6.00 pm. Last entry 45 min. before closing. Closed in Dec. and Jan. and on first working day of the week.

Rheinfels

The largest castle ruin on the Middle Rhine. Visitors who tour the Rheinfels today are surprised by the size of the ruins, by the labyrinth of defense passages and underground mine corridors, some of which are still accessible today. A visit to the castle museum gives an impression of the significance of the castle.

56329 St. Goar | Tel. +49 6741-7753 or - 383 (TI) I burg-rheinfels.com burg-rheinfels@st-goar.de

OPENING TIMES: 9th to 23rd of Mar., 27th of Oct. to 10th of Nov. daily open: CASTLE: 9.00 am to 5.00 pm MUSEUM: 10.00 am to 12.30 pm and 1.00 pm to 4.30 pm

24th of Mar. to end of Oct. daily

CASTLE: 9.00 am to 6.00 pm MUSEUM: 10.00 am to 12.30 pm and 1.00 pm to 5.30 pm. Last entry 1 hour before closing. In winter closed on 11th of Nov. to 08 of Mar.

Ehrenburg

Not only as a hotel and restaurant, but also a venue with an unusual range of leisure activities, a trip to the adventure castle promises fun for the whole family.

56332 Brodenbach / Mosel Tel. +49 2605 - 3077 | ehrenburg.de kontakt@ehrenburg.de

OPENING TIMES: Beginning of spring until All Saints 'Day Mo. to Sa. 10.00 am to 6.00 pm, Su. and public holiday 11.00 am to 6.00 pm

Cycling & nordic walking

Boppard lies directly on the 120 km

(75 mile) long Rhine cycle path which runs from north to south through the

Rhine Valley on both banks. The many

ship and ferry terminals which allow reg-

ular 'bank hopping' are a special feature

of cycle touring along the romantic Rhine.

Up in the hills, the 'Schinderhannes cycle

path' offers an idyllic cycle route and its

starting point at Emmelshausen can eas-

ily be reached via the Hunsrück Railway.

Town library



The town library offers children, young people and adults:

- over 14,000 books
- over 1.400 audio books on CDs
- over 550 films on DVDs
- More than 80,000 digital media (eBooks, eAudios, ePapers...) available around the clock on the 'Onleihe Rheinland-Pfalz' lending platform
- tiptois, bookies und tonies
- internet, free WLAN
- events

Town library I Untere Fraubachstraße 8 I Tel. +49 6742-10311 stadtbuecherei@boppard.de | stadtbuecherei-boppard.de

OPENING TIMES:

Monday 10.00 am to 2.00 pm, Tuesday to Thursday 10.00 am to 12.00 pm and 3.00 pm to 6.00 pm, Friday 10.00 am to 2.00 pm

Boppard Town Hall (V)



The cultural site in the heart of the town is located directly next to the historic market place. Numerous events take place here: theatre, music and choral concerts, as well as cabaret and comedy shows. Entrance tickets are available online at ticket-regional.de

Oberstr. 141 (Market Place) | stadthalle@boppard.de | boppard-stadthalle.de


Cinema



Regular film shows. For further details see the display cases at the town hall or visit cinema-boppard.de

'cinema-Programmkino' VHS Boppard e.V. film club | Oberstraße 141 (town hall) | Tel. +49 6742-81939 | info@cinema-boppard.de cinema-boppard.de

Cycling



Bike hire and repair service: Fahrradstudio Lüdicke Tel. +49 6742-4736

OPENING TIMES:

Monday to Friday 9.00 am to 6.00 pm, Saturday 9.00 am to 1.00 pm Nov. to Feb. closed on wednesdays I Rental fee per day/bike: from € 8.50

Boppard Bike Park



Boppard bike park is a small park with a dirt track and a free ride route. The dirt park is suitable for beginners and advanced cyclists. The free ride route is about 1.1 km (around 3/4 of a mile) long, the height difference is just under 200 m. In the upper part there are large, fast jumps. After a crossroads that you have to go over, it carries on with a large, fast drop and jumps.

Nordic walking



Further information: tg-boppard.de

The Rhine Valley offers Nordic walking routes and viewpoints with lovely landscapes on its slopes and hills right next to the river. The paths in the Bopparder Hamm winegrowing area, on the Eisenbolz and around Fleckertshöhe are particularly highly recommended. There are Nordic walking events on Thursdays with expert guides.

Rambling



Wonderful hiking routes and footpaths open up the Rhine Valley and the Hunsrück heights. The Rheinsteig runs cross regional on the right bank of the Rhine. Between Bonn, Koblenz and Wiesbaden, the 320-km long long-distance hiking trail leads up and down mainly narrow paths and challenging inclines through forests and vineyards. From Boppard you can reach the Rheinsteig easily via the Boppard ferry.

On the left bank of the Rhine, the RheinBurgenWeg trail leads along a length of approx. 200 km through the unique cultural landscape from the Rolandsbogen near Remagen to the Mäuseturm near Bingen, crossing Boppard and its districts. Both offer spectacular views of the Rhine Valley, the river and its castles.

Another outstanding long-distance hiking trail, one of Germany's top trails, begins in Boppard: The Saar-Hunsrück-Steig. The 410kilometre long hiking trail starts from here via Idar-Oberstein on the Nahe, Hermeskeil, the eastern Hunsrück and Saar-Hunsrück Nature Park, past the Saar loop trail at Mettlach in Saarland, Perl on the Moselle to Trier.







Middle Rhine Rock Climb



As the only alpine rock climb north of the Alps, the Middle Rhine rock climb enables ramblers to walk through the natural landscape in a way that you would not expect in a low mountain range. You should only walk this demanding route wearing sturdy walking boots and if you have a good head for heights and are sure-footed. Equipment is

necessary for children and inexperienced people (lending service: Aral service station, Tel. +496742-2761).



Combination Hunsrück Railway and Hiking



One of the most beautiful hiking tours connects the Middle Rhine Valley with the Hunsrück: the Hunsrück Railway hiking trail. The trail follows the 16 km track from Emmelshausen station to Boppard station. Combined with an unforgettable ride on the Hunsrück Railway over the steepest mountain railway stretch north of the Alps, hikers can expect spectacu-

lar views. They can also enjoy a view from the 'Liesenfelds Hut' onto the Hubertus Viaduct before following the path under the impressive overpass. Another highlight of the way is the Elfenlay with great views over the Rhine river loop.



Circular Hiking Trails 'Traumschleifen'



The so-called Boppard 'Traumschleifen' ('dream loops') are circular hiking trails with lengths of 5 to 15 km that pass through the 10 districts and will prove to you that Boppard is beautiful everywhere. The seven premium hiking trails certified by the German Hiking Institute offer a memorable hiking experience. Among them is the Ehrbach-

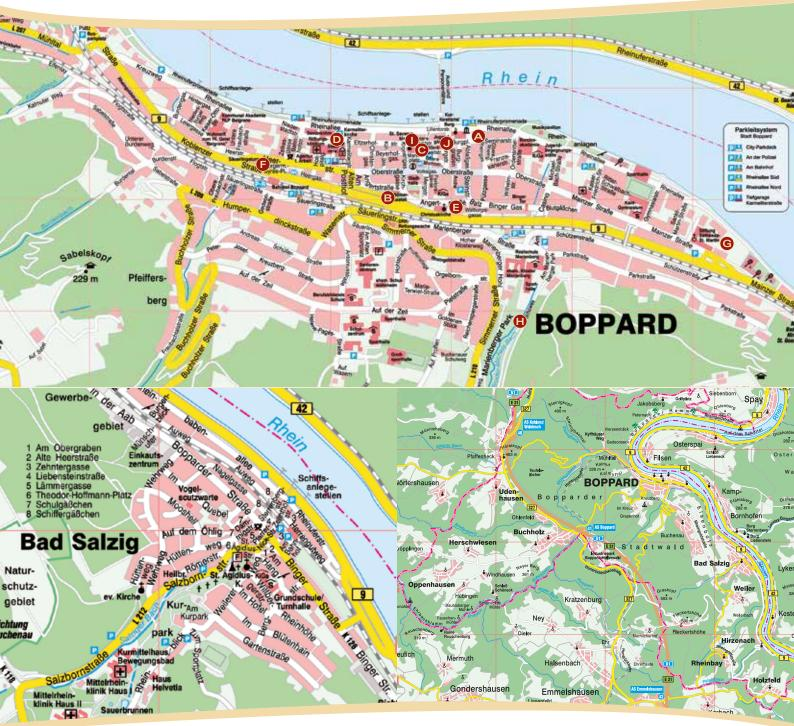
klamm 'dream loop', certified with 93 adventure points. As the name 'Fünfseenblick' ('five lake view') reveals, hikers can expect breathtaking views of the Rhine Valley along this circular hiking trail.

But the Elfenlay, Hasenkammer, Marienberg and Rheingold river loops also offer similar views, including the latter's famous Edgar Reitz View. With 87 adventure points, the Klettersteig loop trail, which runs parallel to the Mittelrhein via ferrata, is a relaxed alternative to the alpine hiking experience.



Comprehensive information and maps about our hiking trails are available at boppard-tourismus.de/wandern or at the Tourist Information Boppard.

Boppard & Bad Salzig town map



Bopparder Hamm



Winegrowing

Wine and the Middle Rhine are inseparable, and there is no better place than Bopparder Hamm at the gates of the town of Boppard to enjoy the majestic vineyards which produce a very fine, exclusive wine to delight the spirit.

The vineyards of Bopparder Hamm which dominate the sweeping loop of the Rhine are visual proof of Boppard's reputation as the home of outstanding winegrowing estates. The south-facing slopes enjoy an ideal angle to the sun, are able to utilise the river's body of water as thermal storage and are well protected both from the west and from the east, which is even more favourable for the mini-climate. In short, it constitutes the optimum environment for the cultivation of excellent wine. The Bopparder Hamm vineyard covers an area of 75

hectares and thus is the largest single vineyard in the Middle Rhine. It is divided up into highclass individual estates, such as Elfenlay, Fässerlay, Weingrube, Mandelstein, Feuerlay, Ohlenberg and Engelstein. The uncontested star among the vines is still the Riesling, which, because of the deep, weathering rock with its slate content. here produces a wine of a quite distinctive character. Typical aromas such as apple, mint and various spices give the Boppard Riesling an unmistakable flavour and offer the wine connoisseur wonderful taste ex-

periences. However, the best of sites could not produce a wine of such high quality without the passionate commitment and know-how of local winegrowers who really know how to bring forth iewels of taste from their wines. Work in the Bopparder Hamm vineyards is still typically manual and is done almost exclusively on the laborious. steep slopes. Anyone coming here at any time of the year will see winegrowers busy pruning, tving in the vines and looking after the leaves and grapes. Walks and rambles through the Bopparder Hamm lead directly to the nursery for the vines, which will one day produce the fully ripe grapes for wine. A highlight of exploring the vinevards is the 'Middle Rhine Spring Wine Festival' which

takes place at the end of April and offers a selection of good wine and culinary delights. Around a dozen Boppard winegrowers, working in tandem with catering companies, offer a very special, sensual Rhine and wine experience. The highlight of the Boppard wine event is the annual Wine Festival at the end of September and beginning of October. Throughout the year however there are friendly wineries, cosy open-air festivals and of course many individual wine tastings at the vinevards themselves which are all part of the aromatic vine trail which both locals and visitors love to follow

WEINGUT ROLF BACH

Beyerhofgasse 8 Boppard Tel. +49 6742-3309

WEINGUT DIDINGER

Rheinuferstaße 13 Osterspai Tel. +49 2627-512 weingut-didinger.de



WEINGUT HEILIG GRAB

Zelkesgasse 12 Boppard Tel. +49 6742-2371 heiliggrab.de

WEINGUT KÖNIGSHOF

Rheinallee 43 Boppard Tel. +49 6742-2330 weingutkoenigshof.de

WEINGUT TONI LORENZ

Ablaßgasse 4 Boppard Tel. +49 6742-958990 lorenz-weine.de

WEINGUT MÜLLER

Mainzer Straße 45 Spay Tel. +49 2628-8741 weingut-matthiasmueller.de

WEINGUT AUGUST & THOMAS PERLL

Oberstraße 77 – 81 Boppard Tel. +49 6742-3906 perll.de

WEINGUT WALTER PERLL

Ablaßgasse 11 Boppard Tel. +49 6742-3671 weingut-walter-perll.de

WEINGUT SCHNEIDER

Kaiser-Otto-Straße 2 Boppard Tel. +49 6742-2373 michael-schneider.wine

WEINGUT VOLK

Koblenzer Straße 6 Spay Tel. +49 2628-8290 weingutvolk.de

WEINGUT WEINGART

Peterspay 1 Spay Tel. +49 2628-8735 weingut-weingart.de



BOPPARDER WEINKONTOR

Heerstraße 197 Boppard Tel. +49 6742-801804 bopparder-weinkontor.de

STRAUSSWIRTSCHAFT NOHBERSCH NICKELA

Engels family Wilhelmstraße 8 Boppard Tel. +49 6742-2477 weingut-engels-weiler.de

VINEUM

Kronengasse 14 Boppard Tel. +49 6742-2678 vineum.com

WEINBISTRO LÖSER-SISTERHENN

Leiergasse 26 Boppard Tel. +49 6742-4500 loeser-sisterhenn.de

Cafés Inns

CAFÉ AM MARKT

Oberstraße 145 Boppard Tel. +49 6742-2484 hauptsache-schokolade.de

CAFÉ BALDEAU

Rheinallee 38 Boppard Tel. +49 6742-2570

CAFÉ CAROLUS

Fazenda Haus Sabelsberg Sabelstraße 27 Boppard Tel. +49 6742-8983934 sabelsberg.de

CHOCOBAR

Kronengasse 20 Boppard Tel. +49 6742-801998

CAFÉ HÄHN

Oberstraße 133 Boppard Tel. +49 6742-2534

CAFÉ HILLEN

Rhein-Mosel-Straße 27 Boppard, Buchholz Tel. +49 6742-3382

BÄCKEREI NICKENIG

Marktplatz 14 Boppard Tel. +49 6742-2318

CAFÉ VOLK

Bopparder Straße 1 Boppard, Bad Salzig Tel. +49 6742-6298 mittelrheintal eatbu.com

CAFÉ ZEITGEIST

Untere Marktstraße 10 Boppard Tel. +49 6742-8967800 cafezeitgeist.jimdo.com

COLONIAL CAFÉ

Heerstraße 191 Boppard Tel. +49 6742-801044

EISCAFÉ DA MIRKO

Kronengasse 6
Boppard
Tel. +49 6742-3977
eiscafe-da-mirko.eatbu.com

EISCAFÉ DE LORENZI

Oberstraße 149 Boppard Tel. +49 6742-81194

EISCAFÉ LO STIVALE

Marktplatz 3 Boppard Tel. +49 6742-1770

EISCAFÉ TOSCANI

Oberstraße 92 Boppard Tel. +49 6742-6708

ANTONIUSSTUBE

Binger Straße 3 Boppard, Bad Salzig Tel. +49 6742-60338 antoniusstube de

BUCHHOLZER KEBAP PIZZAHAUS

Am Heidepark 7 Boppard, Buchholz Tel. +49 6742-8963420

CHEERS KEBAPHAUS

Am Heidepark 4 Boppard, Buchholz Tel. +49 6742-898973

IMBISS AM MÜHLBACH

Koblenzer Straße 235 Boppard Tel. +49 6742-5585

KEBAB HAUS KNOBI-BONBON

Heerstraße 175 Boppard Tel. +49 6742-958755

ORIENT-GRILL

Oberstraße 142 Boppard Tel. +49 6742-82242

RITTERSTUBE

Kronengasse 18 Boppard Tel. +49 6742-3991

SIXTIES

Rheinallee 35 Boppard Tel. +49 6742-9689052

TENNE

Mittelstraße 35 Boppard, Oppenhausen Tel. +49 6742-182828 gasthaus-tenne.de

VIERSEENBLICK

Vierseenblick Boppard Tel. +49 6742-3540



Restaurants Restaurants



ALBONA

Rheinallee 47 Boppard Tel. +49 6742-8442720 albona-boppard.de

ALTE SCHMIEDE

Kronengasse 24 Boppard Tel. +49 6742-81142 alteschmiede-boppard.de

BAUDOBRIGA

Rheinallee 43 Boppard Tel. +49 6742-80550 baudobriga.de

BAUM'S RHEINHOTEL

Binger Straße 17 Boppard, Bad Salzig Tel. +49 6742 -941660 baums-hotel.de

LE BRISTOL

Rheinallee 41 Boppard Tel. +49 6742-1020 bellevue-boppard.de

LE CHOPIN

Rheinallee 41 Boppard Tel. +49 6742-1020 bellevue-boppard.de

CLAUSUR SOMMERRESTAURANT

Heerstraße 172 Boppard Tel. +49 6742-8070 ebertor.de

LA CORONA

Rheinallee 36 Boppard Tel. +49 6742-2220 rhein-hotel-krone.de

DALYAN GRILL

Oberstraße 89 Boppard Tel. +49 6742-81369

DER JAKOB

Im Tal der Loreley Boppard Tel. +49 6742-8080 jakobsberg.de

BRASSERIE EBERBACH

Heerstraße 172 Boppard Tel. +49 6742-8070 ebertor de

EINSTEIN'S PLACE

Rheinallee 33
Boppard
Tel. +49 6742-5074
rheinhotellilie de

EISERNER RITTER

Zur Peterskirche 10 Boppard, Weiler Tel. +49 6742-93000 eiserner-ritter de

FLIGHT'S END

Im Tal der Loreley Boppard Tel. +49 6742-8080 jakobsberg.de

FONDELS MÜHLE

Mühltal 8 Boppard Tel. +49 6742-5775 fondelsmuehle.de

GEDEONSECK

Gedeonseck Boppard Tel. +49 6742-2675 gedeonseck-boppard.de

GLEIS 3/4

Bürgermeister-Syrree-Platz Boppard Tel. +49 6742-941385

LE GOURMET

Rheinallee 27 – 30 Boppard Tel. +49 6742-30010 hotel-rheinlust.de

HAPPY'S

Am Heidepark 2 Boppard, Buchholz Tel. +49 6742-9414599

KARMELITERHOF

Karmeliterstraße 1 Boppard Tel. +49 6742-4848 karmeliterhof-boppard.de

KLOSTERKELLER

Heerstraße 172 Boppard Tel. +49 6742-8070 ebertor.de

NIKOPOLIS

Hunsrückhöhenstaße 2 Boppard, Buchholz Tel. +49 6742-9419429 nikopolis-buchholz.de

Restaurants Restaurants



OHM PATT

Steinstraße 30 Boppard Tel. +49 6742-2366

PERLE AM RHEIN

Rheinbabenalle 15 Boppard, Bad Salzig Tel. +49 6742-6224 perle-am-rhein.com

REBSTOCK

Rheinallee 31 Boppard Tel. +49 6742-8289912 rebstock-boppard.de

RHEINSAAL

Rheinallee 27 – 30 Boppard Tel. +49 6742-30010 hotel-rheinlust.de

RICHARD VON CORNWALL

Burgplatz 2 Boppard Tel. +49 6742-9418300 cornwall-boppard.de

RÖMERBURG

Burgplatz 3 Boppard Tel. +49 6742-82353 roemerburg-boppard.de

SCHNUGGEL ELSJE

Untere Marktstraße 24 Boppard Tel. +49 6742-898975 schnuggel-elsje.de

SEVERUS STUBE

Untere Marktstraße 7 Boppard Tel. +49 6742-3218 severus-stube de

LO STIVALE

Marktplatz 3 Boppard Tel. +49 6742-1770

TACCONE

Brodenbacher Straße 22 Boppard, Buchholz Tel. +49 6742-3150 hotel-taccone.de

TANNENHEIM

Bahnhof Buchholz 3 Boppard, Buchholz Tel. +49 6742-2281 hotel-tannenheim de

WAIDBLICK

Im Tal der Loreley Boppard Tel. +49 6742-8080 jakobsberg.de

WIRTSHAUS ANDERS

Mühltal 6 Boppard Tel. +49 6742-896754 wirtshaus-anders.de

ZUM REBSTOCK

Rheinstraße 87 Boppard, Hirzenach Tel. +49 6741-2539 rebstock-hirzenach de

ZUR ALTEN SCHMIEDE

Udostraße 28 Boppard, Udenhausen Tel. +49 6742-4527



BABY CHANGING FACILITIES

Tourist Information, Boppard Tel. +49 6742-3888 Marktplatz (Marketplace)

BANKS

KREISSPARKASSE RHEIN-HUNSRÜCK All branches: Tel. +49 6761-8510

Branch Boppard: Bürgermeister-Syree-Platz 1

Branch Bad Salzig: Bopparder Straße 5

Branch Buchholz: Heidestraße 59 a

VOLKSBANK RHEIN-NAHE-HUNSRÜCK EG All branches Tel. +49 671-3780

Branch Boppard: Marktplatz 9

Cash terminal Bad Salzig: Bopparder Straße 80

Branch Buchholz: Am Heidepark 1 b

BOPPARD FERRY

Tel. +49 6742-899722 Rheinallee

BREAKDOWN RECOVERY SERVICE

Tel. +49 6742-2447 Recovery service Koblenzer Straße 240 – 244

CAMPSITE & MOTORHOME PARK

Campingpark Sonneneck Tel. +49 6742-2121 Boppard, B9, Koblenz direction

CAMPSITE / YOUTH CAMPSITE

Boppard-Kreuzberg jzp-boppard.de

CLOTHES CLEANING / ALTERATIONS

Tel. +49 6742-801508 Oberstraße 87

Tel. +49 6742-4087 Christengasse 10

DAILY PARKING FOR MOTORHOMES

Daily parking for motorhomes Koblenzer Straße/B9 Remigiusplatz (currently only limited use possible), alternative Parking Area P2 (car park routing)

DEUTSCHE BAHN AG (German Railways)

Tel. +49 180-6996633 24-hour Information with connection to travel service (sales, personal advice)

GEMEINSCHAFTS-KLINIKUM MITTELRHEIN, HEILIG GEIST (Hospital)

Tel. +49 6742-1010 Bahnhofstraße 7

GOLF COURSE

Jakobsberg Hotel & Golf Resort Tel. +49 6742-8080

HERMES BAGGAGE SERVICE

Tel. +49 180-6311211

LOST PROPERTY OFFICE

Tel. +49 6742-1030 Mainzer Straße 46

MINIGOLF

Tel. +49 6742-14 68 or +49 171-846 34 86 Easter to the end of October (weather permitting) Koblenzer Str./Ecke Mühltal

OUTPATIENT CARE UNIT

Tel. +49 6742-801552 Jörg-Peter Mallmann Humperdinckstraße 25

POLICE STATION BOPPARD

Tel. +49 6742-8090 Emergency number: 110 Mainzer Straße 42 – 44

POST OFFICE / GERMAN RAILWAY SERVICE

Tel. +49 6742-801502 Heerstraße 162

SANITÄTSHAUS Wittlich GmbH (Medical equipment store)

Tel. +49 6742-4289 Heerstraße 182

SERVICE STATIONS

Aral service station Tel. +49 6742-2761 Koblenzer Straße 237

HEM service station Tel. +49 6742-3094 Hunsrückhöhenstr. 9 Buchholz

ED service station Tel. +49 6742-80660 Unten in der Aab 1 Bad Salzig

TAXI COMPANYS

Kremser Taxis Tel. +49 6742-5530 and +49 6742-2266 Buchenauerstraße 48

Zimmermann Taxis Tel. +49 6742-3356 Rhein-Mosel-Straße 7

Gras Taxis Tel. +49 6742-82188 Birkenstraße 46

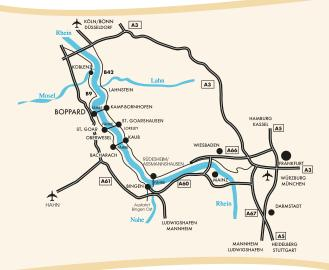
VRM INFO HOTLINE (Rhine-Moselle Transport Association)

Tel. +49 800-5986986

WEEKLY MARKET

Friday 8.00 am to 1.00 pm Marktplatz (Marketplace)

Getting there



By Car:

Coming from Cologne or Mainz on the A 61 motorway: Take exit for Boppard/Buchholz, then follow the signs to Boppard (8 kilometres [5 miles] to town centre).

Coming from the A 3 motorway:

At the "Dernbacher Dreieck" junction, take the A 48 motorway in the Koblenz direction. At the "Koblenzer Kreuz" junction take the A 61 motorway in the Mainz direction as far as the Boppard/Buchholz exit.

You can also get to Boppard on the B 9 highway on the left bank of the Rhine from Koblenz or Bingen and via the 327 (Hunsrück Hills road). The B 42 on the right bank of the Rhine is directly linked to Boppard by ferry.

By Train:

Boppard train station is directly linked with the regional express network. You reach Boppard via Koblenz, Mainz and Frankfurt.

By Air:

The "Frankfurt-Hahn" Airport in Hunsrück is only 55 kilometres (approx. 34 miles) away from Boppard. The distance from the major airport of Frankfurt is 100 kilometres (approx. 62 miles), and the distance to the Cologne/Bonn Airport is 110 kilometres (approx. 69 miles).

By Boat:

Boppard is linked with all inter-regional shipping-line traffic.



Tel. +49 6742-3888 | Fax +49 6742-81402 www.boppard-tourismus.de | tourist@boppard.de